

Volume 7A: Figures

Figures for Chapter 6

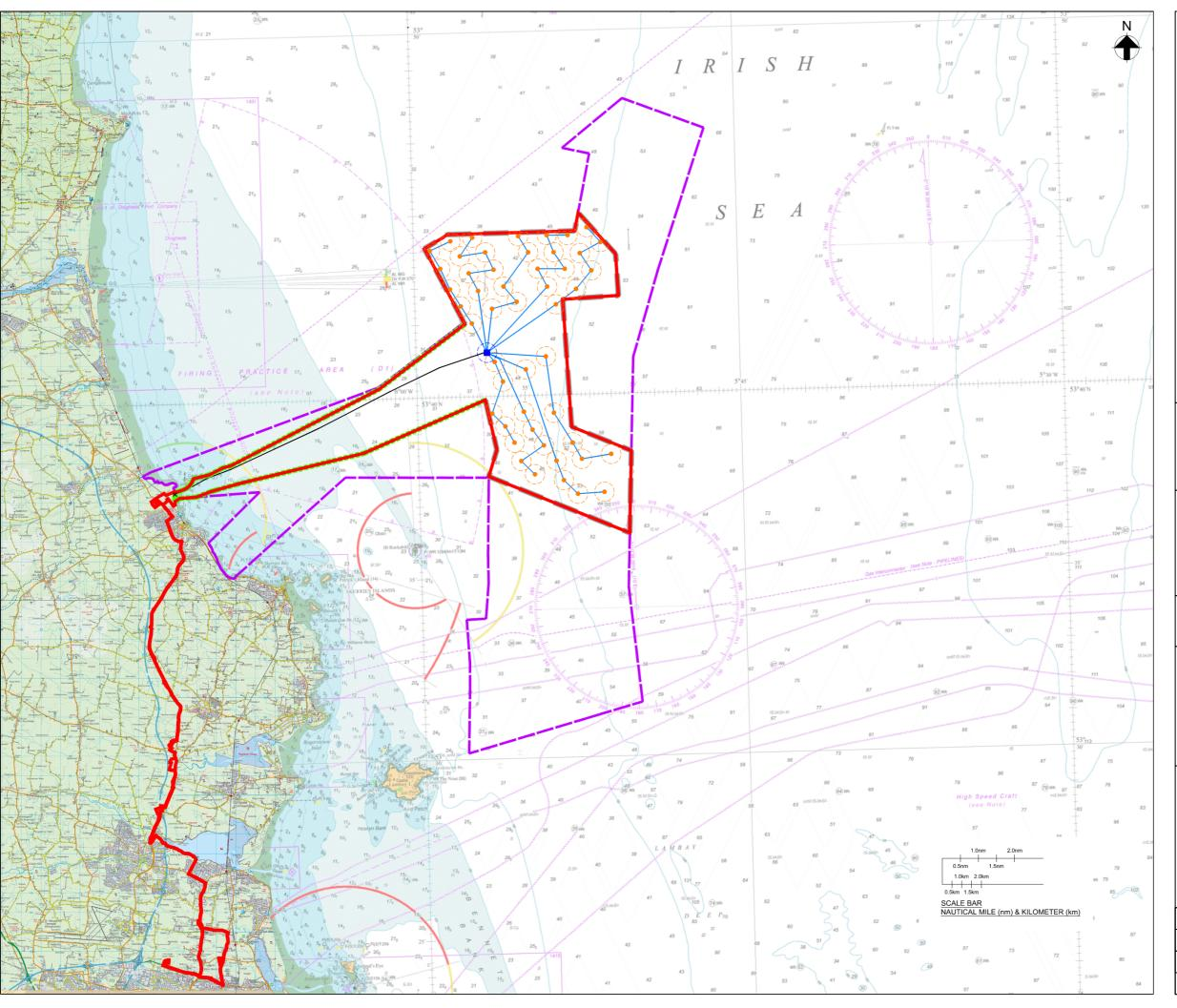
Description of the Proposed Development – Offshore

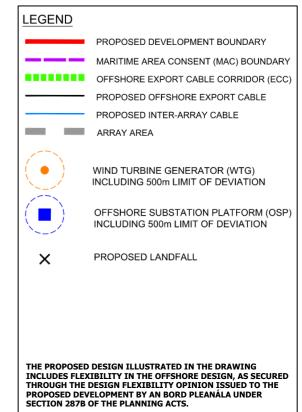












CYAL50382430 © Tailte Éireann - Surveying

Licence 36961 © Crown Copyright and/or database rights. Reproduction by permission of the Keeper of Public Records and the UK Hydrographic Office (www.ukho.gov.uk/copyright)

North Irish Sea Array

ARUP

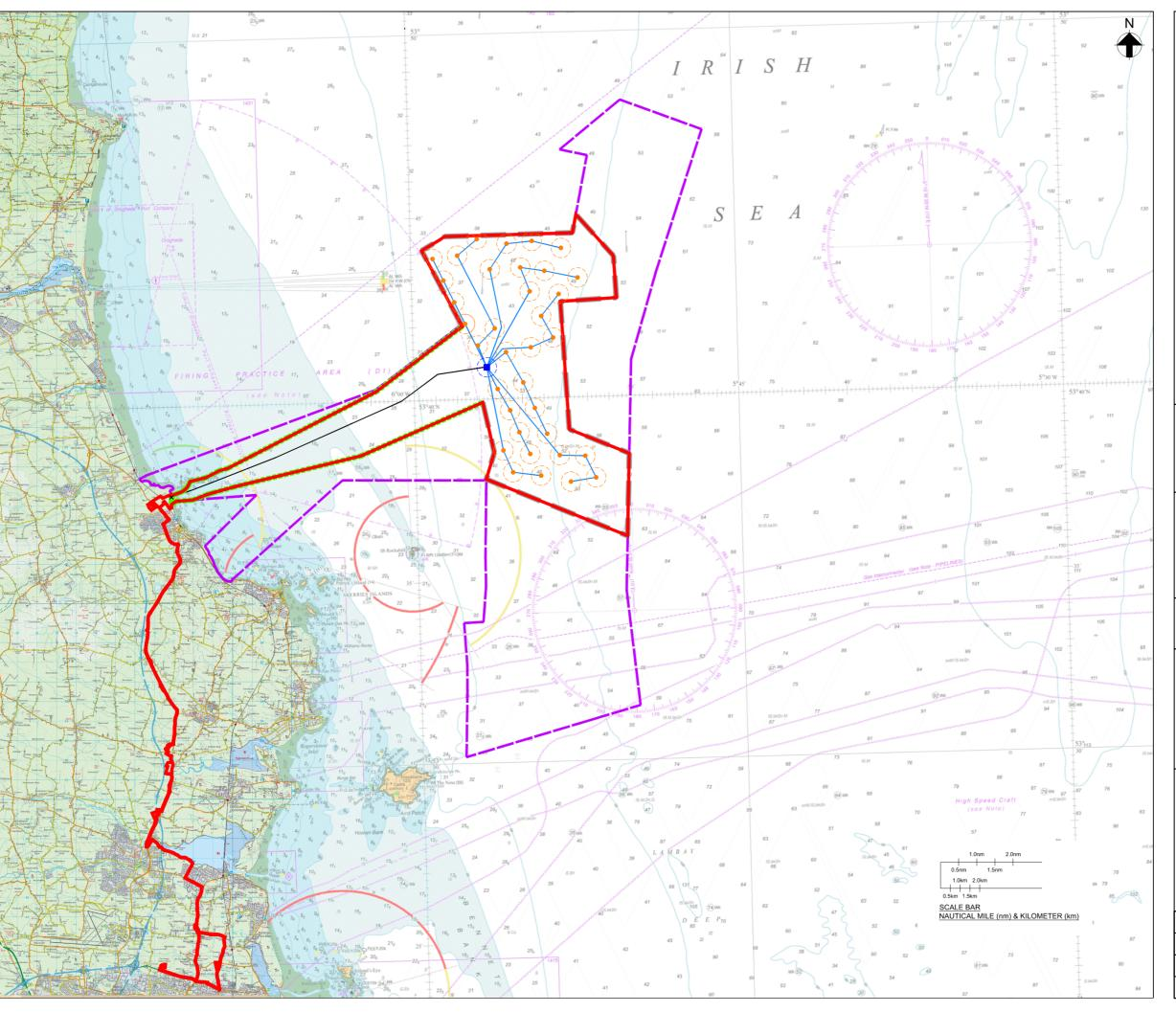
roject

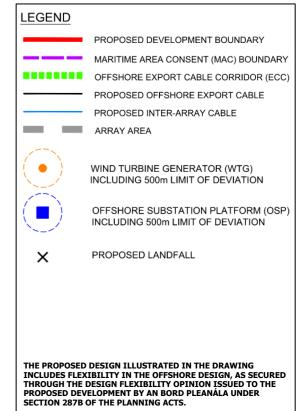
North Irish Sea Array Offshore Wind Farm

Figure Title

Proposed Layout -Project Option 1 (49 Wind Turbine Generators)

Job No:	281240	Figure No:
Date:	May 2024	
		6.1
Status:	Issue	





CYAL50382430 © Tailte Éireann - Surveying

Licence 36961 © Crown Copyright and/or database rights.
Reproduction by permission of the Keeper of Public Records
and the UK Hydrographic Office (www.ukho.gov.uk/copyright)

North Irish Sea Array

ARUP

roject

North Irish Sea Array Offshore Wind Farm

Figure Title

Proposed Layout Project Option 2 (35 Wind Turbine Generators)

Job No:	281240	Figure No:
Date:	May 2024	
		6.2
Status:	Issue	